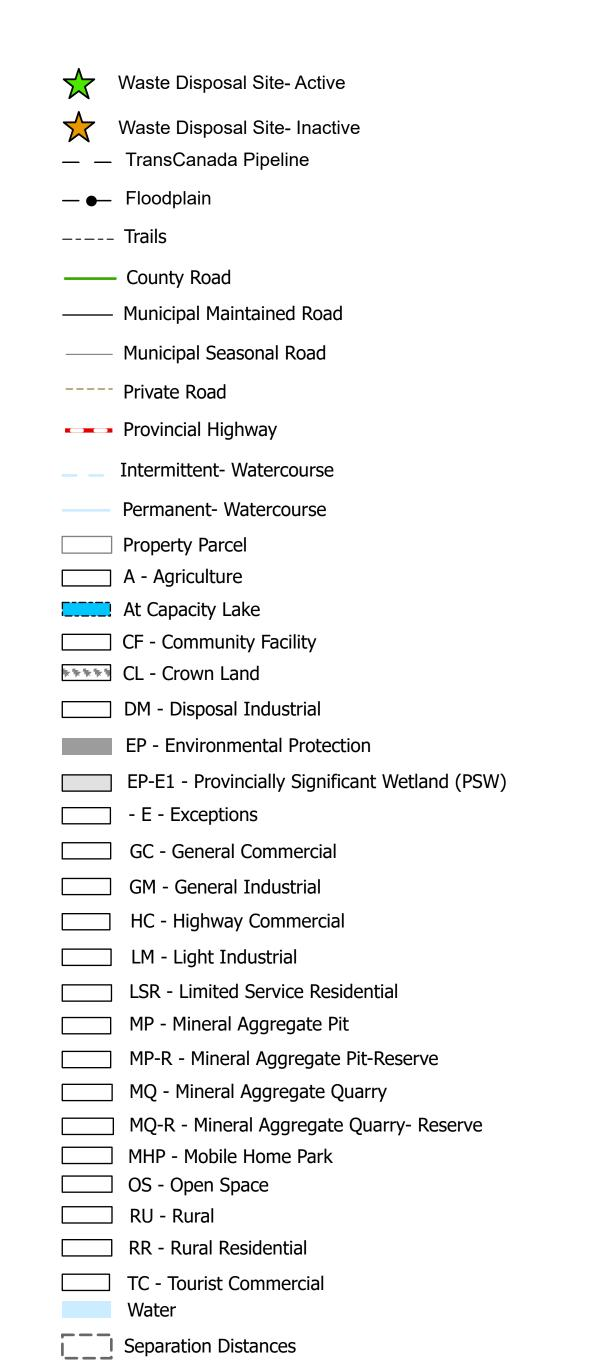


Township of McNab/Braeside Zoning By-law Schedule 'A' Map 1 - West Half



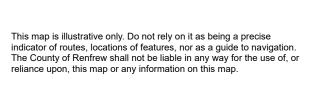
Zone	Feature	Required Minimum
DM	Waste Disposal Site	500 metres
EP-E1	Provincially Significant Wetland (PSW)	120 metres
EP-E2	Area of Natural and Scientific Interest – Life Science (ANSI)	120 metres
EP-E3	Area of Natural and Scientific Interest – Earth Science (ANSI)	50 metres
MP and MP-R	Sand and Gravel Resource and Licensed Pit	300 metres
MQ and MQ-R	Bedrock Resource and Quarry	500 metres

Corporation of The Township of McNab/Braeside

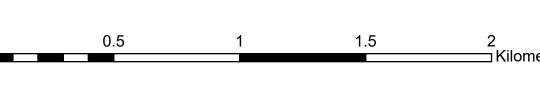
This is Schedule 'A' to the By-law Number <u>2025-54</u>. Passed the <u>17<sup>+th</sup></u> day of <u>June</u> 20<u>25</u>. Signatures of Signing Officers











White Lake Map 11

1496 1510 1482 SLEEPY HOLLOW RD

Glasgow Station 247
1126 Map 5

Stewartville

<sup>5</sup> Map, 9

RU-E4

Burnstown
Map 3